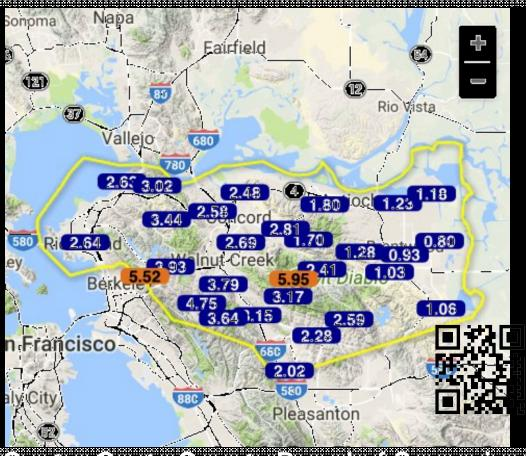
FASITAVASTORANOS OSMOWSTAWSTOREDIST

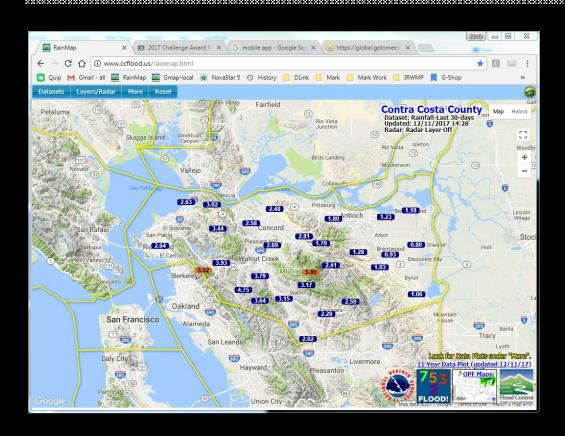




Gennik: Gesik: Gennny Freine (e) Suezhvistens

December 12, 2017

MVS1KBBOULEICH Simme Verroloois:



Proposition 84 Water Bond

The Safe Drinking Water, Water Quality and Supply, Flood Control, River and Coastal Protection Bond Act of 2006: Public Resources Code Section 75032.

Webpage - \$5,000



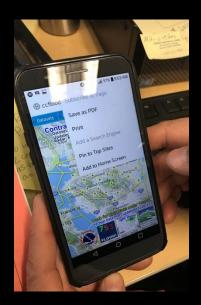









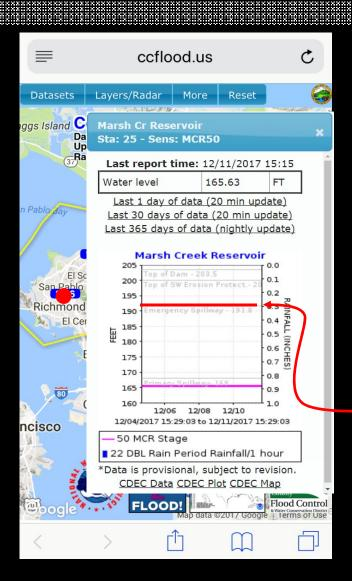








ii Tansiesies



Outside Legal Delta

- Installed and working.
- Flood Stages will be set.
- Plots will be available
 on RainMap with flood
 stages for many of
 the gauges.



FLOOIS





Flood Forecasting

- of rain for the season starting on July 1 (year)
- of rain in the last 30 days (month)
- of rain in the last 7 days (week)
 - of rainfall is forecast in the next 24 hours (day)

FLOOD!

If these conditions are met, flooding may occur sometime in the next 24 hours.

www.cccounty.us/RainMap

Instructions to add the shortcut on your phone home screen

iPhone

- -Go to www.cccounty.us/RainMap in Safari.
- -Click the share button () at the bottom of the browser screen.
- -Click "Add to home screen".
- -Rename Title if desired.
- -Click "Add".
- -The Flood Control District Logo should appear on your home screen like an app and is a link to the RainMap.



Android

- -Go to www.cccounty.us/RainMap in Chrome.
- -Click the triple dot button (:) at the top of the browser screen.
- -Click "Add to Home Screen".
- -Rename Title if desired.
- -Click "Add".
- -The Flood Control District Logo should appear on your home screen like an app and is a link to the RainMap.





www.cccounty.us/FloodControl facebook.com/CCCFCD



PAGIA VATORI OSAGNAMARA

- Gets information into hands of the public.
- Enhances flood risk awareness.
- Increase awareness of, and access to County services.





INGITAWARANA OSAOMAMAKARANA

