CONTRA COSTA COUNTY

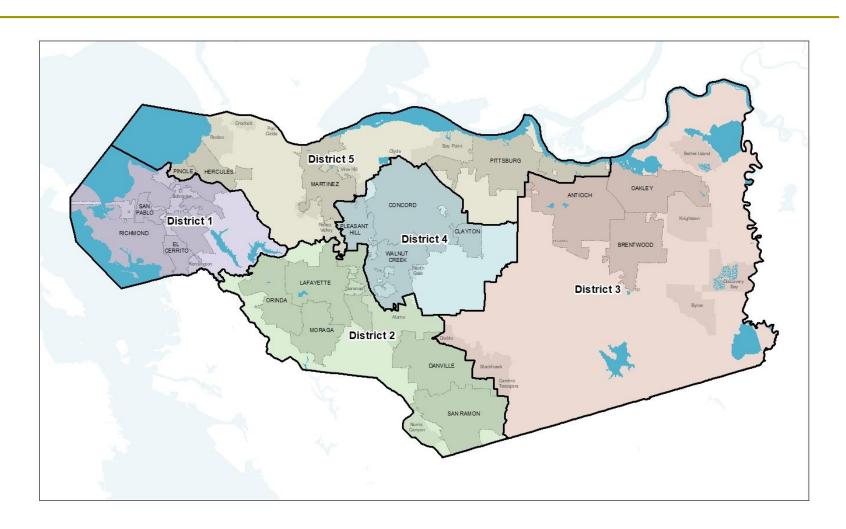
BOARD OF SUPERVISORS REDISTRICTING

PUBLIC HEARING # 2 October 5, 2021

Contra Costa County Redistricting

- Redistricting is necessary to comply with Equal Protection Clause, 14th Amendment, U.S. Constitution, "one person, one vote"
- Board redistricting last occurred in 2011 (Ord. 2011-15)
- In Contra Costa County, the Board of Supervisors is responsible for drawing supervisorial districts. This must be done using Official U.S. Census data, that was released on September 20, 2021.

2011 BOARD REDISTRICTING MAP



GOVERNING LAW

- 14TH Amendment, Equal Protection Clause, U.S. Constitution – "one person, one vote"
- California Elections Code, Sections 21500-21509
- Voting Rights Act of 1965
- AB 849 & SB 1108 & SB 594

CALIFORNIA LAW MANDATORY REQUIREMENTS

- **Strict Time Limits** Elections Code section 21501 requires that the boundaries of the supervisorial districts shall be adopted by the board no later than **December 15, 2021**
- Before adopting a final map, the board shall hold at least four (4) Public Hearings
- One before draft maps are drawn
- At least two (2) after the maps are drawn
- At least one on a Saturday, Sunday or after 6:00 PM Monday through Friday
- Public Hearings at a fixed time regardless of other agenda items, but Board may first conclude any item being discussed

Redistricting Public Hearing Schedule

AUGUST 10, 2021 @ 9:00 AM Redistricting Public Hearing #
--

September 20, 2021 Release of California State Adjusted 2020 Census Redistricting Data

October 19, 2021 @ 6:15 PM Public Hearing #3

October 23 – 28, 2021 <u>District Workshops</u>

November 9, 2021 @ 9:00 AM Public Hearing #4

November 23, 2021 @ 9:00 AM Public Hearing #5

December 15, 2021 Statutory Deadline to complete Redistricting

Redistricting Individual Supervisorial workshop Schedule

- □ Saturday, October 23, 2021 @ 9:00 AM at the San Ramon City Hall, 7000 Bollinger Canyon Road, San Ramon 94583 Hosted by Supervisor Candace Andersen
- □ Sunday, October 24, 2021 @ 12:00 NOON County Board chambers, 1025 Escobar Street, Martinez 94553 by zoom only Hosted by Supervisor Diane Burgis
- Monday, October 25, 2021 @ 7:00 PM at the Pleasant Hill Community Center Perera Pavilion, 320
 Civic Drive, Pleasant Hill 94523 Hosted by Supervisor Karen Mitchoff
- □ Tuesday, October 26, 2021 @ 7:00 PM County Board chambers, 1025 Escobar Street, Martinez 94553 by zoom only Hosted by Supervisors Diane Burgis & Federal Glover
- Wednesday, October 27, 2021 @ 6:30 PM at the San Pablo City Hall, 1000 Gateway Avenue, San Pablo 94806 Hosted by Supervisor John Gioia
- □ Thursday, October 28, 2021 @ 7:00 PM County Board chambers, 1025 Escobar Street, Martinez 94553 zoom only Hosted by Supervisor Federal Glover

Community Online Workshop Schedule

- □ First Community Workshop was conducted by Districtr on September 15, 2021
- October 13, 2021 at 4:00 PM presented in Spanish & Hosted by Districtr
- October 14, 2021 at 2:00 PM Hosted by Districtr
- These are Technical Workshops intended for the public to learn how the online mapping application works and how to submit Suggestions for Community of Interests or suggestions for Supervisorial District maps
- More information is available at www.CoCoRedistricting.org

CALIFORNIA FAIR MAPS ACT RANKED PRIORITIES

To the extent practicable, supervisorial districts shall be geographically
contiguous. Areas that meet only at the points of adjoining corners, are
separated by water and not connected by a bridge, tunnel or regular ferry
service are not contiguous.
Geographic integrity of any local neighborhood or local Community of Interest
(COI) shall be respected in a manner that minimizes its division.
To the extent practicable, geographic integrity of a city or census designated
place shall be respected in a manner that minimizes its division.
Supervisorial district boundaries should be easily identifiable and
understandable by residents. To the extent practicable, supervisorial districts
shall be bounded by natural and artificial barriers, by streets, or by the
boundaries of the county.
To the extent practicable, and where it does not conflict with the preceding
criteria in this subdivision, supervisorial districts shall be drawn to encourage
geographical compactness in a manner that nearby areas of population are not
bypassed in favor of more distant populations.
The Board of Supervisors shall <u>not</u> adopt supervisorial district boundaries for
the purpose of favoring or discriminating against a political party.

Community of Interest

- A "community of interest" is a population that shares common social or economic interests that should be included within a single supervisorial district for purposes of effective and fair representation.
- A "Community of interest" can be almost anything, but must be identifiable by a specific geographic area

GUIDING PRINCIPLES / CRITERIA

- When possible maintain communities of interest together in a single district and avoid splitting communities.
- Communities of interest may be defined by existing boundaries for
 - Cities
 - School Districts
 - Special Districts
 - Unincorporated communities
- Examples of Community of Interests:

Examples of Communities of Interest

- Urban and rural interests
- Housing patterns and living conditions (urban, suburban, rural)
- Cultural, religious, and language characteristics
- Communication and transportation networks
- Transportation hubs / centers
- Redevelopment areas
- School districts / attendance areas
- Congressional or State legislative districts

- Income levels
- Educational backgrounds
- Age demographics, household size / family size
- □ Group quarters, housing owners vs. renters
- Policy issues (concerns about crime, education, etc.)
- Employment and economic patterns (How are community residents employed? What is the economic base of the community?)
- Health and environmental conditions
- Work opportunities

- Social interests
- Community centers
- □ Parks / dog parks
- Media markets
- Occupations and lifestyles

POPULATION GROWTH

- Official 2020 U.S. Census data must be used as basis for the Board's redistricting
- Census 2020 redistricting data was scheduled to be released by April 1, 2021 – however, the data was not released until August 12,2021 in "Legacy" format.
- The California Official Redistricting Database is responsible for redistricting data and was released on September 20, 2021and included incarcerated population reallocation numbers

Contra Costa County Population & Deviation from the Mean

2020 over/under population		2020		
	Over/Under	Population	Deviation	
Supervisor district 1 John Gioia	-8,315	225,298	-3.56%	3.56%
Supervisor district 2 Candace Andersen	10,166	243,779	4.35%	4.35%
Supervisor district 3 Diane Burgis	6,658	240,271	2.85%	
Supervisor district 4 Karen Mitchoff	-3,955	229,658	-1.69%	
Supervisor district 5 Federal Glover	-4,555	229,058	-1.95%	
Equal Population -0-		1,168,064	7.91%	7.91%
		233,613		

Contra Costa County represents the State's Overall Demographic Makeup

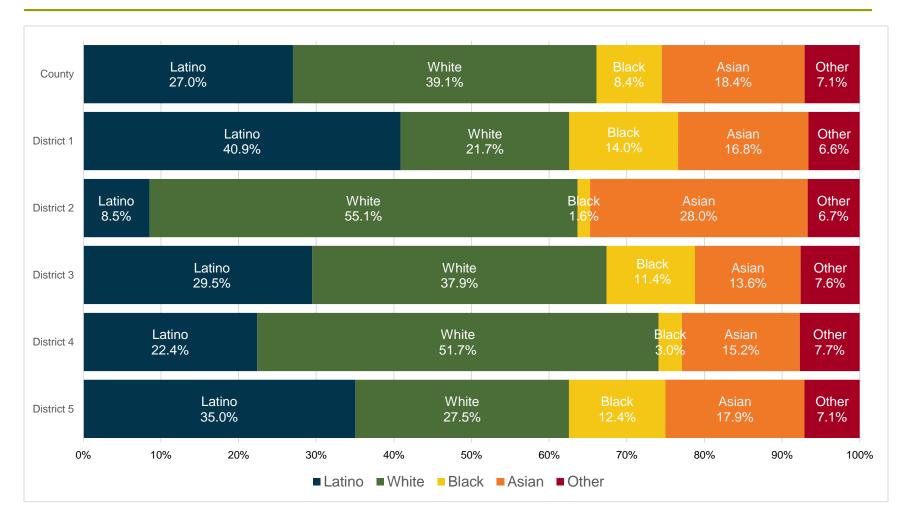
According to a SF Chronicle analysis of 2020 Census Data, San Diego County best represents the state's overall demographic makeup when considering its share of white, Hispanic, Black and Asian residents, as well as the number of adults. Data on other non-Hispanic race groups or on other Data such as income are not collected as part of the 2020 Census.

The Article said that Contra Costa County had the fourth smallest deviation based on:

	Share of	Difference
	Population	from State
White	39%	+4%
Asian	18%	+3%
Hispanic	27%	-12%
Black	8%	+3%
Adults	77%	-1%

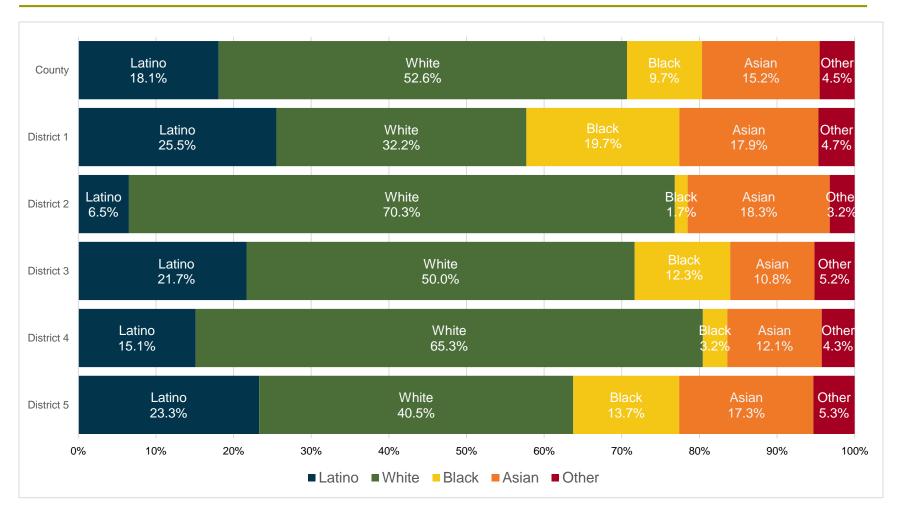
SF Chronicle by Nami Sumida August 29, 2021

All Supervisorial districts have become more diverse over the past decade



Data Source: 2020 U.S. Census

CITIZEN VOTING AGE POPULATION BY SUPERVISORIAL DISTRICT

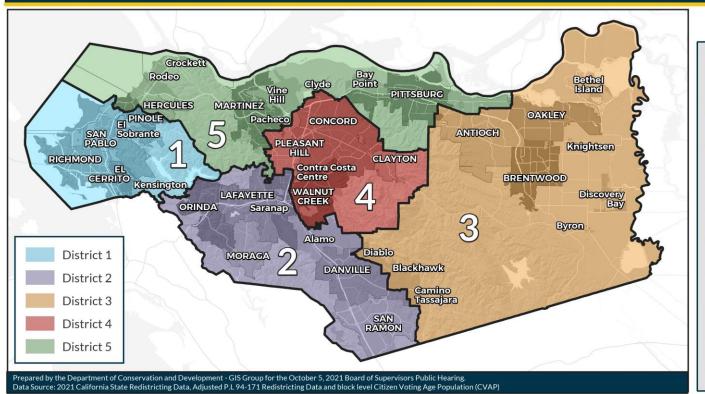


DATA ANALYSIS & MAPPING

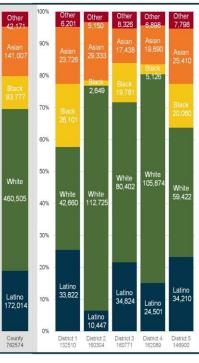
- Existing Department of Conservation and Development (DCD) staff and resources, including GIS mapping program, are used to map district boundaries
- On September 20, 2021 the California Official Census Data was available, & DCD began mapping district boundary alternatives
- However, the Fair Maps Act prohibits the County from releasing any County Draft Proposals of district boundary alternatives until October 12, 2021 (21 days after the Official Data was available)

CONTRA COSTA COUNTY

DRAFT - 2021 Supervisorial Districts Current (2011) Districts Overview Map and Data



Citizen Voting Age Population (CVAP) by Race and Ethnicity



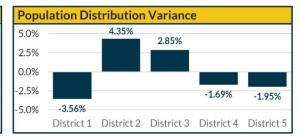
Total Variation

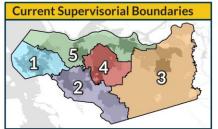
7.91%

2021 Population

Population: 1,168,064 Equal Distribution: 233,613 Citizen Voting Age Population (CVAP): 762,574

Population by District					
District	Population	Variance	Percent		
District 1	225,298	(8,315)	-3.56%		
District 2	243,779	10,166	4.35%		
District 3	240,271	6,658	2.85%		
District 4	229,658	(3,955)	-1.69%		
District 5	229,058	(4,555)	-1.95%		





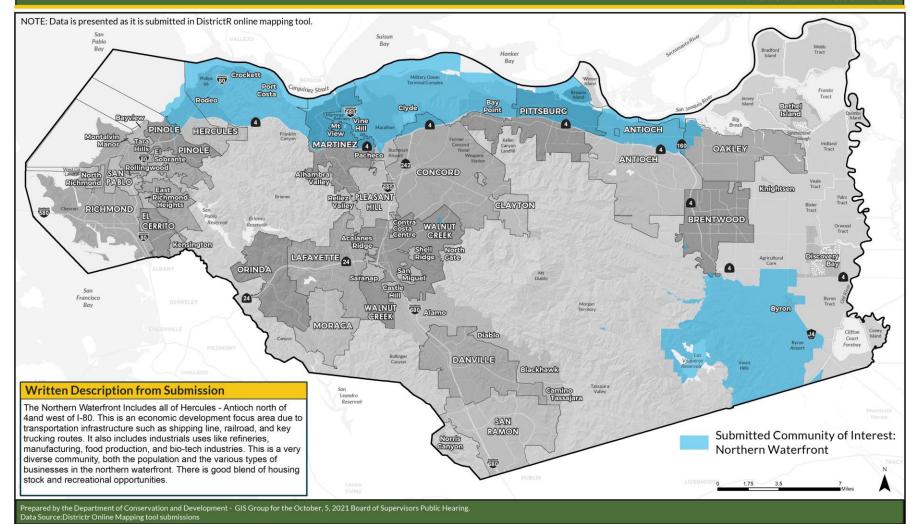
County's Districtr Mapping Program

- Allows members of the public:
 - Draw map proposals for Community of Interests or proposals for Supervisorial Districts
 - Submit their proposals to the Board of Supervisors
 - Explain why Community of Interests should not be split between supervisorial districts
 - Make comments on Community of Interests or maps submitted by others

WWW.CoCoRedistricting.org

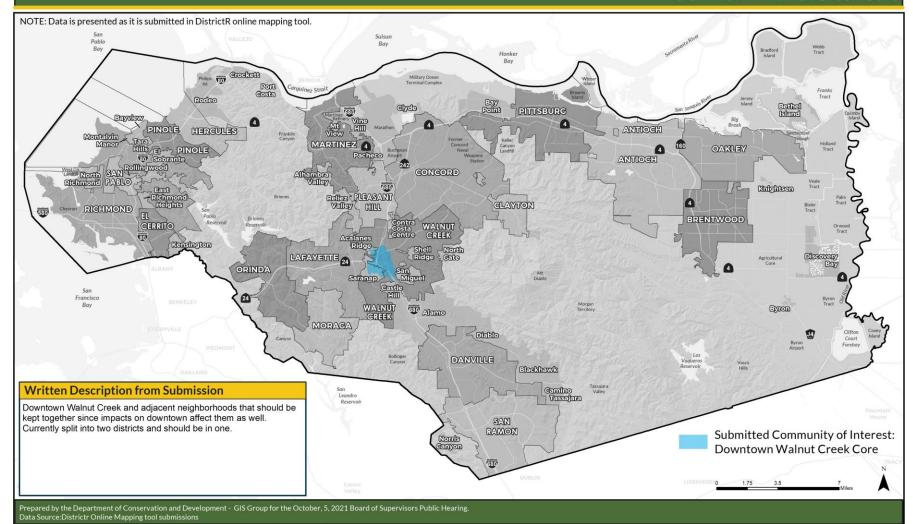
CONTRA COSTA COUNTY

Community of Interest Submission c2632 Northern Waterfront



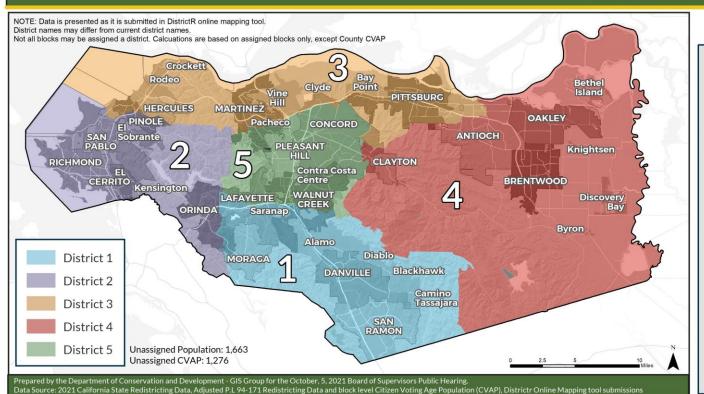
CONTRA COSTA COUNTY

Community of Interest Submission c2635 Downtown Walnut Creek Core

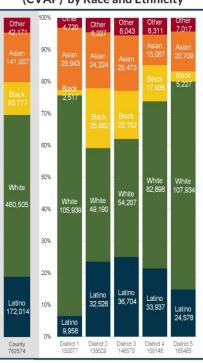


Community Submission p4715 Ron's District Map Overview Map and Data

CONTRA COSTA COUNTY



Citizen Voting Age Population (CVAP) by Race and Ethnicity



Concept Total Variation

2.09%

2021 Population

Population: 1,168,064 Equal Distribution: 233,613 Citizen Voting Age Population (CVAP): 762,574

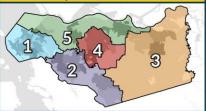
Population by District

District	Population	Variance	Percent
District 1	234,713	1,100	0.47%
District 2	232,974	(639)	-0.27%
District 3	231,071	(2,542)	-1.09%
District 4	231,689	(1,924)	-0.82%
District 5	235,954	2,341	1.00%

Written Description from Submission

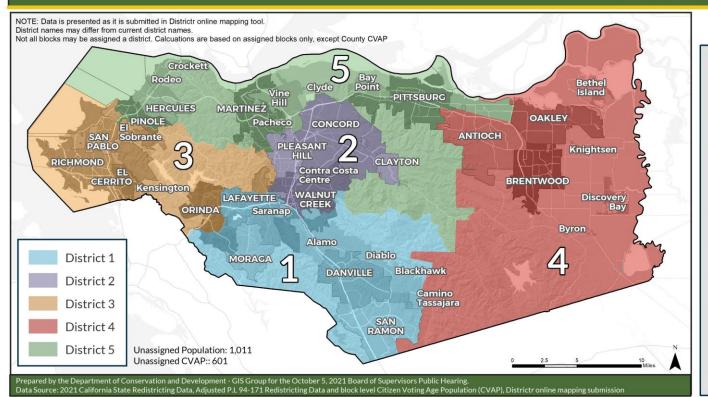
This plan keeps communities of interest within a single supervisorial district. Very importantly, the plan places the Blackhawk/Alamo/Diablo area in the same district with the cities of Danville and San Ramon. Blackhawk/Alamo/Diablo are continguous with Danville and/or San Ramon and residents of those three areas shop and dine in Danville and San Ramon. This entire district is upper-middle class from an economic standpoint and is populated by a large percentage of college-educated residents who have professional occupations.

Current Supervisorial Boundaries

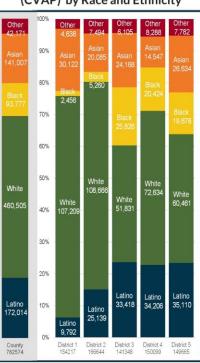


Community Submission p4717 Ron's #2 Map - Overview Map and Data

CONTRA COSTA COUNTY



Citizen Voting Age Population (CVAP) by Race and Ethnicity



Concept Total Variation

4.27%

2021 Population

Population: 1,168,064 Equal Distribution: 233,613 Citizen Voting Age Population (CVAP): 762,574

	Popu	ulation	by D	istrict
--	------	---------	------	---------

District	Population	Variance	Percent
District 1	235,865	2,252	0.96%
District 2	236,831	3,218	1.38%
District 3	236,870	3,257	1.39%
District 4	226,887	(6,726)	-2.88%
District 5	230,600	(3,013)	-1.29%

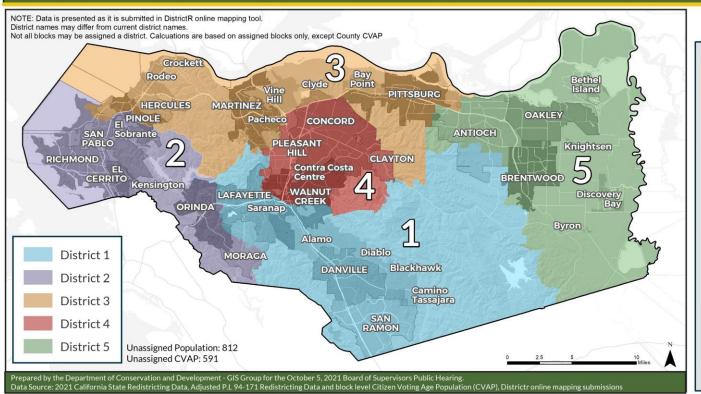
Written Description from Submission

This plan largely maintains each city jurisdiction completely within one supervisorial district. It also brings Blackhawk/Alamo/Diablo into the same district as Danville and San Ramon, which is an imperative. These three areas are contiguous with the cities of Danville and/or San Ramon and completely identify with the two cities. Shopping, dining, and leisure time is primarily spent in Danville and San Ramon.

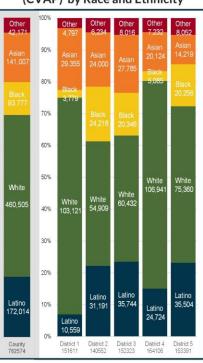


Community Submission p4925 Ron's #3 - Overview Map and Data

CONTRA COSTA COUNTY



Citizen Voting Age Population (CVAP) by Race and Ethnicity



Concept Total Variation

0.38%

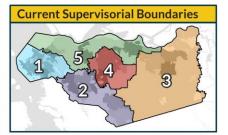
2021 Population

Population: 1,168,064 Equal Distribution: 233,613 Citizen Voting Age Population (CVAP): 762,574

Population by District						
District	Population	Variance	Percent			
District 1	233,070	(543)	-0.23%			
District 2	233,494	(119)	-0.05%			
District 3	233,349	(264)	-0.11%			
District 4	233,374	(239)	-0.10%			
District 5	233,965	352	0.15%			

Written Description from Submission

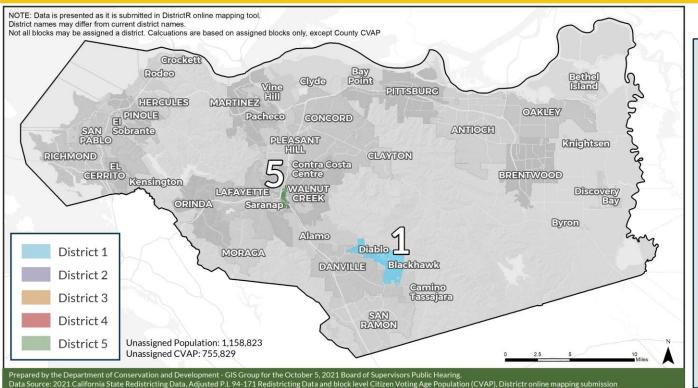
This plan places Blackhawk, Diablo, Alamo, Round Hill into the same district as Danville and San Ramon, which are communities of common interests. Any redistricting plan MUST place these communities in the same district.



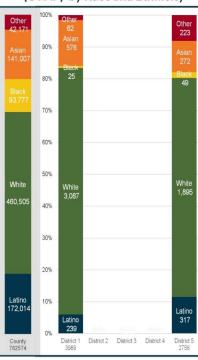
CONTRA COSTA COUNTY

Community Submission p4926

Add Blackhawk & Diabo to District 2 - Overview Map and Data



Citizen Voting Age Population (CVAP) by Race and Ethnicity



Concept Total Variation

NA

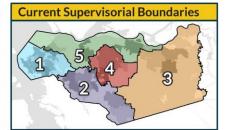
2021 Population

Population: 1,168,064 Equal Distribution: 233,613 Citizen Voting Age Population (CVAP): 762,574

Population by District						
District	Population	Variance	Percent			
District 1	5,019	(228,594)	-97.85%			
District 2	0	(233,613)	-100.00%			
District 3	0	(233,613)	-100.00%			
District 4	0	(233,613)	-100.00%			
District 5	4,222	(229,391)	-98.19%			

Written Description from Submission

Add Blackhawk & Diablo to District 2 and shift a piece of Walnut Creek to District 4



Public Comment Submitted as of September 27, 2021

August 4, 2021 Katie Ricklefs Chair, Democratic Party of Contra Costa County

You will shortly be reviewing the required redistricting of the Supervisorial Electoral Districts. The overwhelming principle we hope you will consider is to take into consideration the Communities of Interest to provide a proper reflection of the people. In this regard, the Democratic Party of Contra Costa County has discussed this matter and, by a unanimous vote, advises you that the fundamental basis of a Community of Interest starts with the maintenance of boundaries of the incorporated cities of the county, all of which have come together historically to present to the state a genuine community of interest by its very formation. We have attached the resolution for your information.

September 4, 2021 Roger Chelemedos

I live in Lafayette on Reliez Valley Road and our area is in Federal Glover's district #5. As a part of the redistricting discussions, I think it is widely accepted that this area (extending your supervisorial territory through Grayson Rd) should be in your district. No offense to district 5, but this area has much more in common with your constituents than we do in more eastern Contra Costa County. Seems to be a holdover from 20+ years ago when this area was aligned more closely with Pleasant Hill. While this county area may never annex into the City of Lafayette, we are in Lafayette school districts and participate in Lafayette Parks and Recreation

September 17, 2021 Don Tatzin Comments

Having lived here for more than forty years, I think the current District 2 boundaries make the most sense of any I have seen. I would like to ensure that Lamorinda remains together.

Contra Costa County Dedicated Redistricting Website Submission Gallery




















Public Outreach

GOAL: to encourage public participation through

- Media outreach
- Good government, civil rights, civic engagement & community groups
- Live translation, if requested 72 hours in advance of meeting
- Publication of notices on the internet
- Publication of notices of required public hearings five days before hearing
- Publication of a draft map at least seven days before adoption
- Publication of relevant demographic data
- Receipt of maps or testimony from the public in writing or electronically

PUBLIC OUTREACH

"ensure transparent process, providing exceptional public access to information"

- Established Redistricting webpage on County website as primary portal for public information/access with up-to-date information and ability for public to provide feedback and comments
- Subject to any modifications required by COVID 19 The County Administrator's Office and DCD provides support virtual or in person for County wide public workshops to provide background, present boundary changes, answer questions, and receive input
- Other outreach efforts include: press releases, public notice in newspapers, CCTV, civic engagement and community groups active in the County as well as other strategies

PUBLIC OUTREACH

"ensure transparent process, providing exceptional public access to information"

Redistricting Communications Report

Email Messaging subscribers	254
-----------------------------	-----

 The Complete Redistricting Communications Report is available (Attachment B to the October 5 Public Hearing Board Order)

December 15, 2021 Deadline

- □ The California Supreme Court extended the time for the California Redistricting Commission to complete its work to December 27, 2021 (it was December 15, 2021).
- □ SB 594 was signed by the Governor on September 24th. This bill adjusts the State deadlines to account for the later redistricting deadline.
- However, neither action impacts the statutory deadline of December 15, 2021 for the County to complete its redistricting of the Board districts.
- Per SB 594, The Secretary of State is required to have signature-in-lieu of filing fee petitions available 7 days after the redistricting deadline (January 3rd). The number of required signatures is reduced by the proportionate reduction in the signature collection period.

BOARD REDISTRICTING 2021

QUESTIONS?