Attachment A



Contra Costa County Redistricting Update Community Input Summary

Redistricting is the once-a-decade process of redrawing the boundaries for Supervisorial districts after the U.S. Census.

The County is committed to a robust public outreach process. The following public comments have been submitted through September 27, 2021.

Key Takeaways:

- 1. Much of the public comment received through the Districtr portal centers on communities of interest in District 2. The following outlines key issues related to District 2:
 - Diablo and Blackhawk should be part of District 2 as they are part of the San Ramon Valley
 - Lamorinda should be kept together and in District 2
 - Portions of unincorporated Contra Costa County in Lafayette Schools should be with Lafayette and in District 2.
- 2. The remainder of the comments centered on keeping al cities or specific portions of a city together
 - a. The Democratic Party of Contra Costa County asked that all cities be kept intact
 - b. One COI submission (Kate) indicated Downtown Walnut Creek and adjacent neighborhoods should be in the same district.

Districtr Redistricting Comment Portal: Community of Interest Maps

- C2632: Northern Waterfront
- C2635: Downtown Walnut Creek
- Note: Ag Core was submitted by staff as an example

Districtr Redistricting Comment Portal: District Maps

- P4715: Ron's District Map
- P4717: Ron's #2 Map
- P4925: Ron's #3
- P4926: Add Blackhawk and Diablo to District 2

Districtr Redistricting Comment Portal: Written Testimony

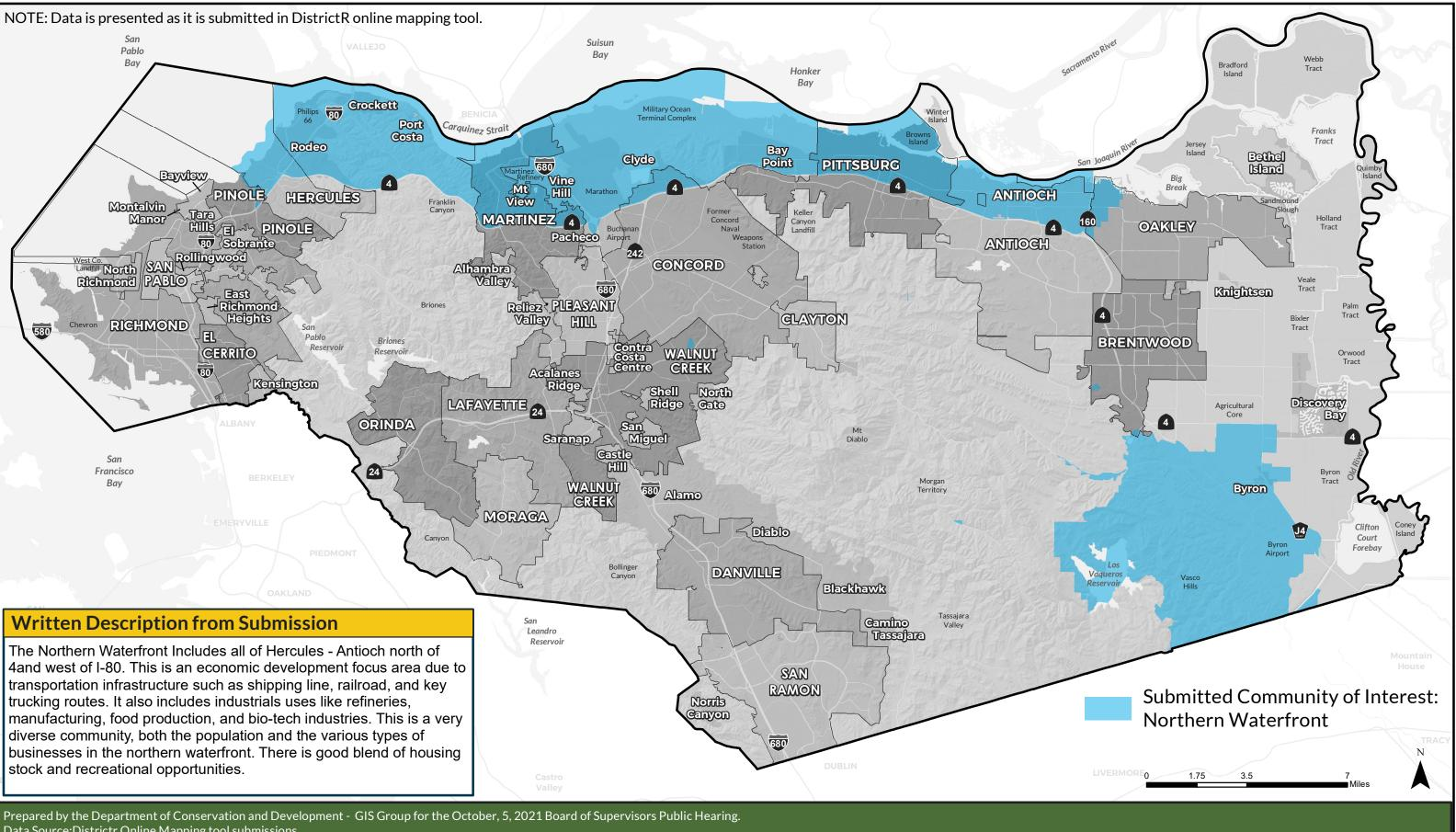
• W4783 - District 2

Online Forms

No Submissions

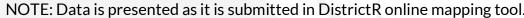
Emails and Letter

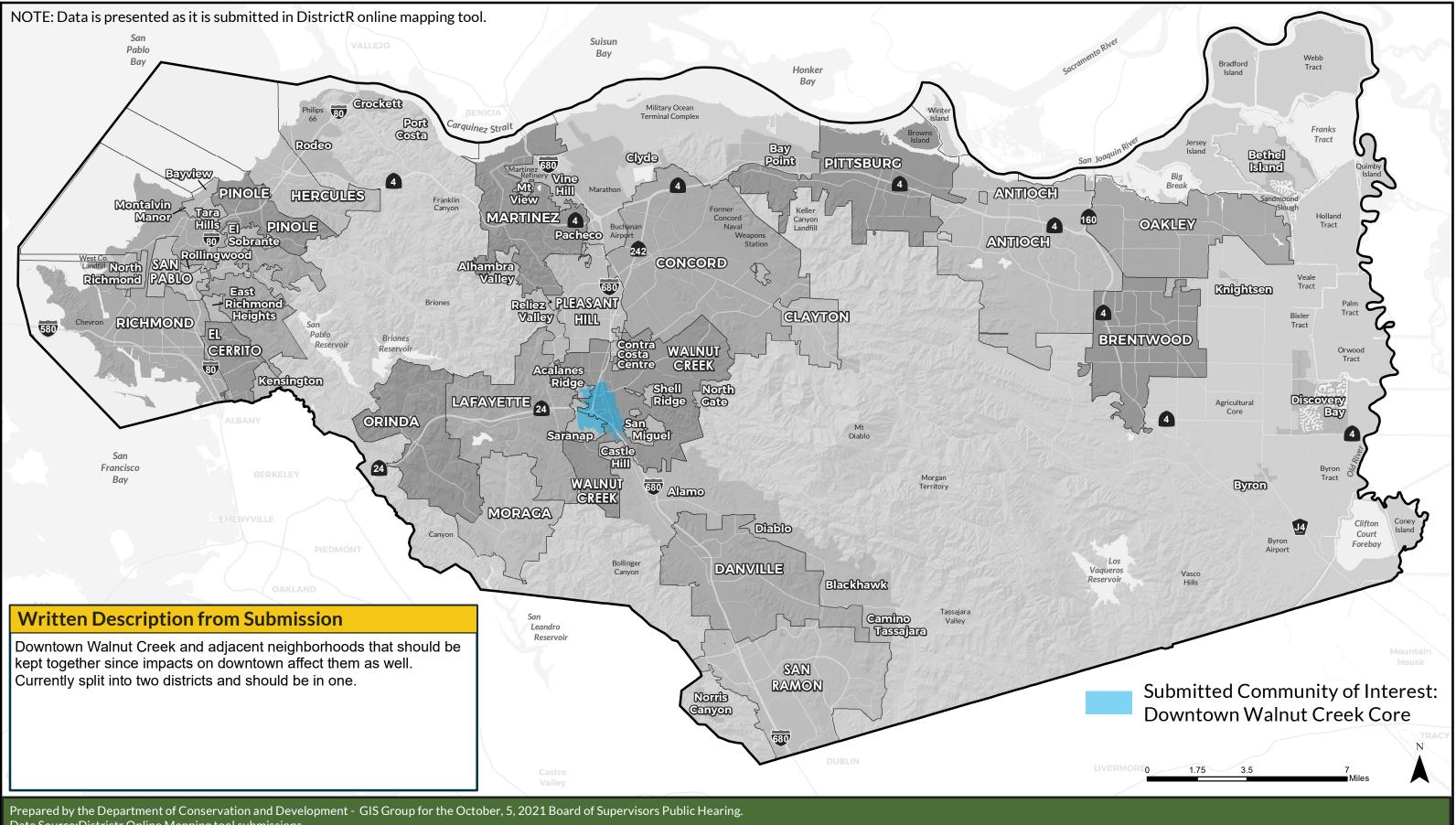
- Letter from the Democratic Party of Contra Costa County via Supervisor Gioia
- Email to Roger Chelemedos via Supervisor Andersen.



Data Source: Districtr Online Mapping tool submissions

Community of Interest Submission c2632 Northern Waterfront

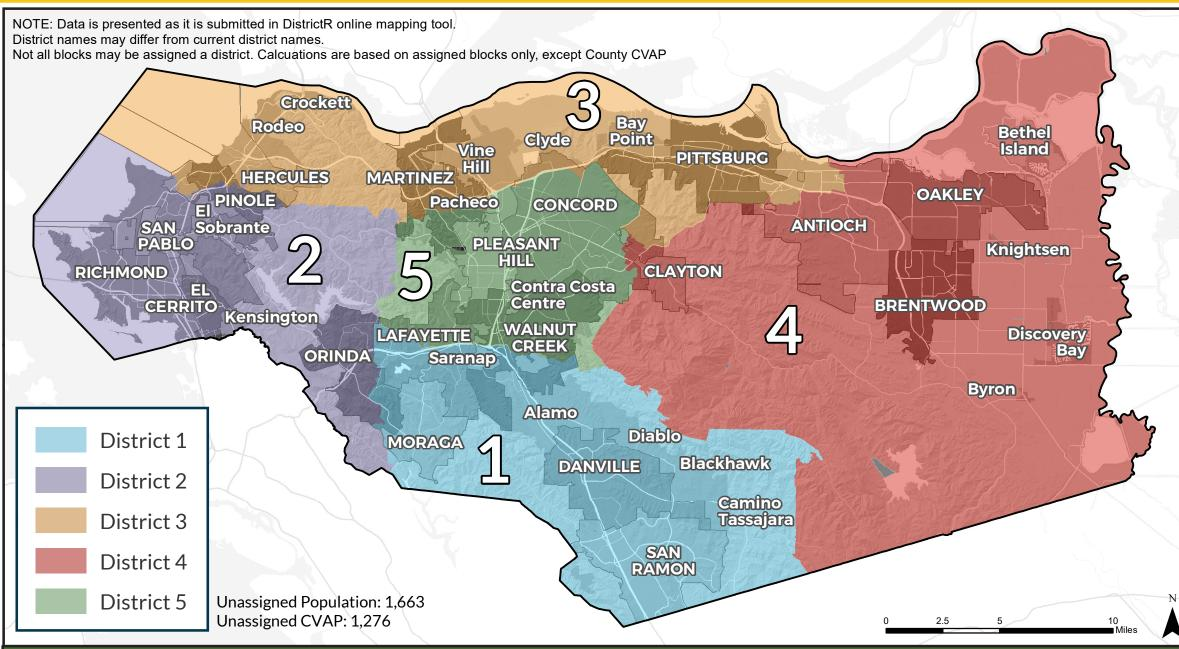




Data Source: Districtr Online Mapping tool submissions

Community of Interest Submission c2635 Downtown Walnut Creek Core

Community Submission p4715 Ron's District Map Overview Map and Data



Prepared by the Department of Conservation and Development - GIS Group for the October, 5, 2021 Board of Supervisors Public Hearing. Data Source: 2021 California State Redistricting Data, Adjusted P.L 94-171 Redistricting Data and block level Citizen Voting Age Population (CVAP), Districtr Online Mapping tool submissions

Concept Total Variation

2.09%

2021 Population

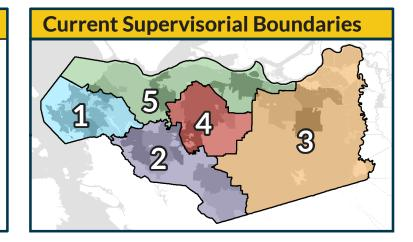
Population: 1,168,064 Equal Distribution: 233,613 Citizen Voting Age Population (CVAP): 762,574

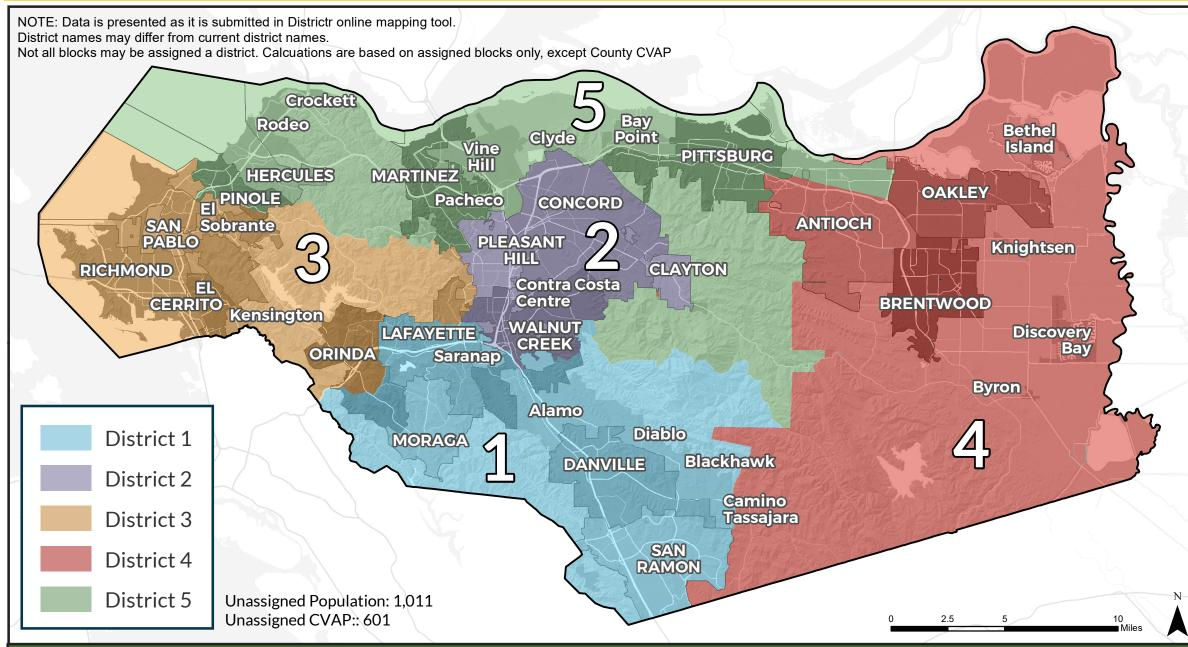
Population by District							
District Population Variance Percent							
District 1	234,713	1,100	0.47%				
District 2	232,974	(639)	-0.27%				
District 3	231,071	(2,542)	-1.09%				
District 4	231,689	(1,924)	-0.82%				
District 5	235,954	2,341	1.00%				

Written Description from Submission

This plan keeps communities of interest within a single supervisorial district. Very importantly, the plan places the Blackhawk/Alamo/Diablo area in the same district with the cities of Danville and San Ramon. Blackhawk/Alamo/Diablo are continguous with Danville and/or San Ramon and residents of those three areas shop and dine in Danville and San Ramon. This entire district is upper-middle class from an economic standpoint and is populated by a large percentage of college-educated residents who have professional occupations.

Other 42,171	100% -	0 ther 4,720	Other 6,227	Other 8,043	Other 8,311	Other 7,017
Asian 141,007	90% -	Asian 29,943	Asian 24,224	Asian	Asian 15,067	Asian 20,709
Black	80% -	Black 2,517	_ ,	25,473	Black 17,935	Black 5,227
93,777	70% -	2,317	Black 25,862	Black 22,152		
	60%					-
White	50% -			White	W hite 82,898	W hite 107,93
460,505	40% -	W hite 105,93	W hite 49,19(-	54,207		-
	30%					-
	20%					-
Latino 172,014	10% -	Latino	Latino 32,526-	Latino 36,704	Latino 33,937	Latino 24,578
County 762574	0% -	District 1 153077	District 2 138029	District 3 146579	District 4 158148	District 5 165465





Prepared by the Department of Conservation and Development - GIS Group for the October 5, 2021 Board of Supervisors Public Hearing. Data Source: 2021 California State Redistricting Data, Adjusted P.L 94-171 Redistricting Data and block level Citizen Voting Age Population (CVAP), Districtr online mapping submission

Concept Total Variation

4.27%

2021 Population Population: 1,168,064

Equal Distribution: 233,613 **Citizen Voting Age Population** (CVAP): 762,574

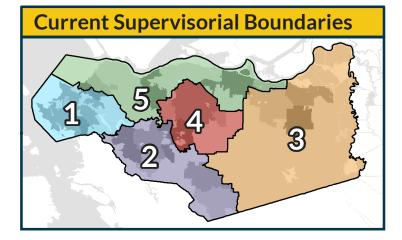
Population by District								
District Population Variance Percent								
District 1	235,865	2,252	0.96%					
District 2	236,831	3,218	1.38%					
District 3	236,870	3,257	1.39%					
District 4	226,887	(6,726)	-2.88%					
District 5	230,600	(3,013)	-1.29%					

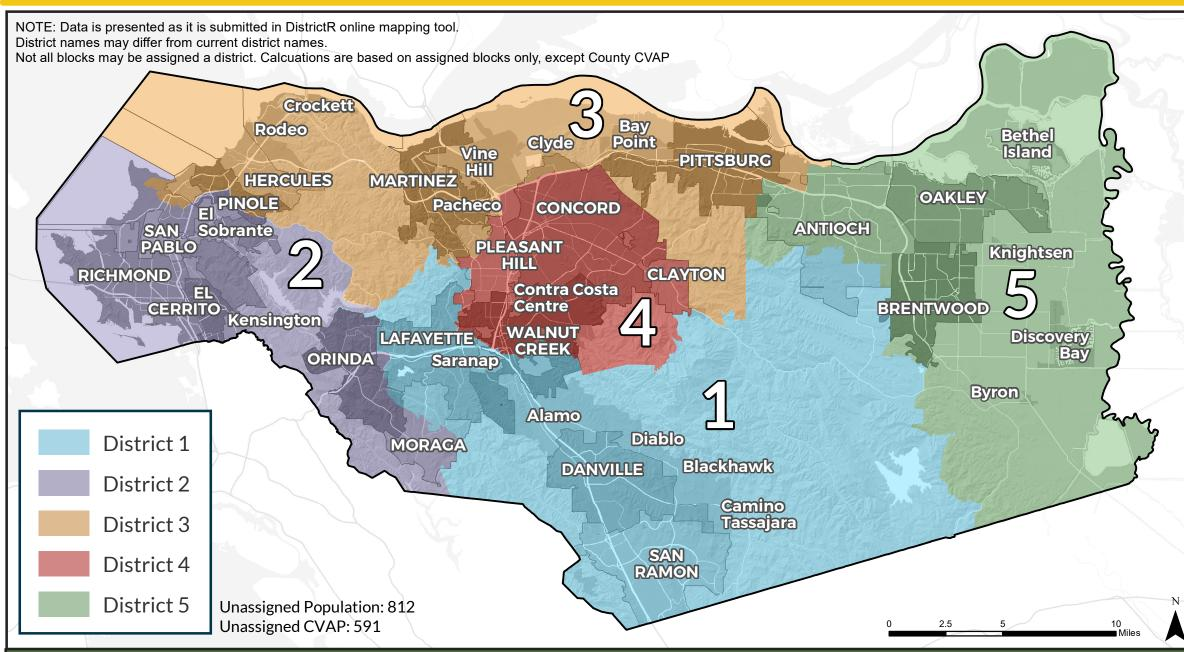
Written Description from Submission

This plan largely maintains each city jurisdiction completely within one supervisorial district. It also brings Blackhawk/Alamo/Diablo into the same district as Danville and San Ramon, which is an imperative. These three areas are contiguous with the cities of Danville and/or San Ramon and completely identify with the two cities. Shopping, dining, and leisure time is primarily spent in Danville and San Ramon.

Community Submission p4717 Ron's #2 Map - Overview Map and Data

_	Other 42,171	100% -	Other 4,638	O ther 7,494	Other 6,105	Other 8,288	O ther 7,782
	Asian 141,007	90% -	Asian 30,122	Asian 20,088	Asian 24,168	Asian 14,547	Asian 26,634
	Black 93,777	80% -	Black 2,456	Black 5,260		Black 20,424	
		70% -			Black 25,826		Black_ 19,678
		60% -					
	W hite 460,505	50% -	White	W hite 108,66	White	W hite 72,634	W hite 60,461
	100,000	40% -	107,20		51,831		
		20% -					
	Latino	10% -		L a the s	Latino 33,418-	Latino 34,206	Latino 35,110
	172,014	0% -	Latino 9,792	Latino 25,139			
	County 762574		District 1 154217	District 2 166644	District 3 141348	District 4 150099	District 5 149665





Prepared by the Department of Conservation and Development - GIS Group for the October 5, 2021 Board of Supervisors Public Hearing. Data Source: 2021 California State Redistricting Data, Adjusted P.L 94-171 Redistricting Data and block level Citizen Voting Age Population (CVAP), Districtr online mapping submissions

Concept Total Variation

0.38%

2021 Population

Population: 1,168,064 Equal Distribution: 233,613 Citizen Voting Age Population (CVAP): 762,574

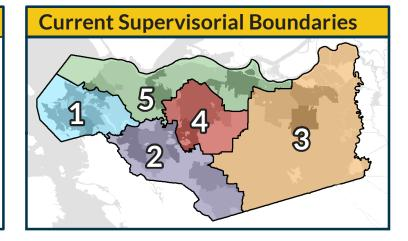
Population by District							
District Population Variance Percent							
District 1	233,070	(543)	-0.23%				
District 2	233,494	(119)	-0.05%				
District 3	233,349	(264)	-0.11%				
District 4	233,374	(239)	-0.10%				
District 5	233,965	352	0.15%				

Written Description from Submission

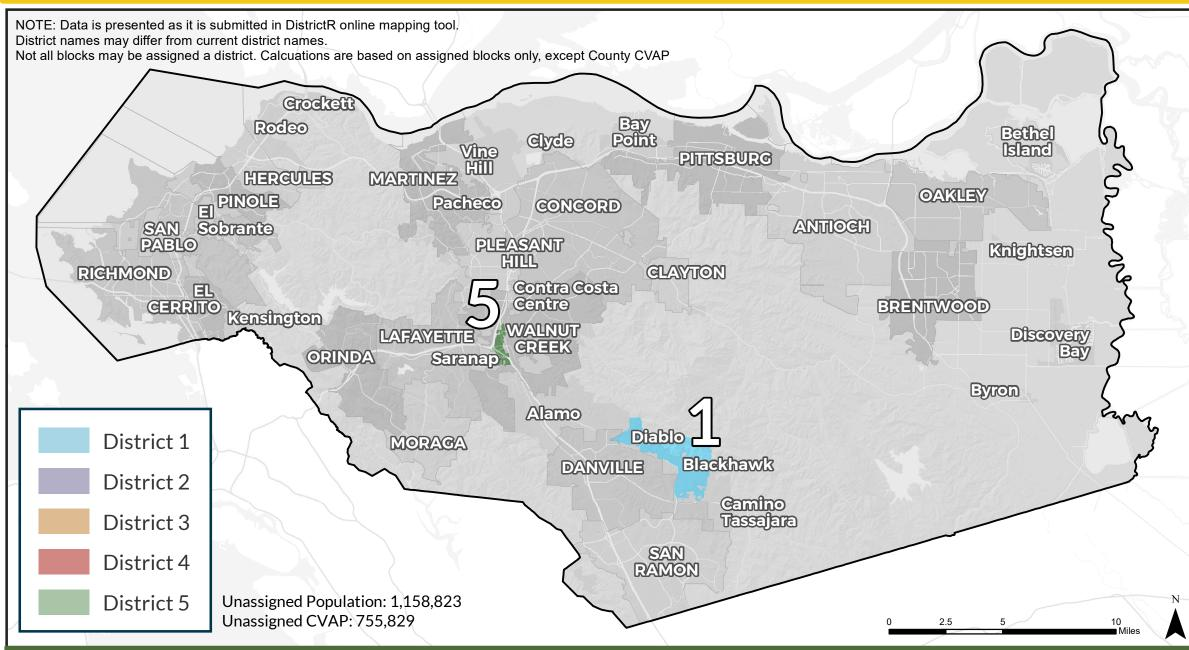
This plan places Blackhawk, Diablo, Alamo, Round Hill into the same district as Danville and San Ramon, which are communities of common interests. Any redistricting plan MUST place these communities in the same district.

Community Submission p4925 Ron's #3 - Overview Map and Data

Other 42,171	100% -	Other 4,797	Other 6,234	Other 8,016	Other 7,232	Other 8,052
Asian 141,007	90% -	Asian 29,355	Asian 24,00(Asian 27,78{	Asian 20,124 Black	Asian 14,219
Black 93,777	80% -	Black 3,779			5,085	Black 20,256
	70% -		Black 24,218	Black 20,346		
	60% -					
White	50% -	White	White	White	W hite 106,94	W hite 75,360
460,505	40% -	103,12	54,909	60,432		
	30% -					
	20% -		Latino	Latino		Latino
Latino 172,014	10% -	Latino	31,191	35,744	Latino 24,724	35,504
County 762574	0% -	10,559 District 1 151611	District 2 140552	District 3 152323	District 4 164106	District 5 153391



Community Submission p4926 Add Blackhawk & Diabo to District 2 - Overview Map and Data

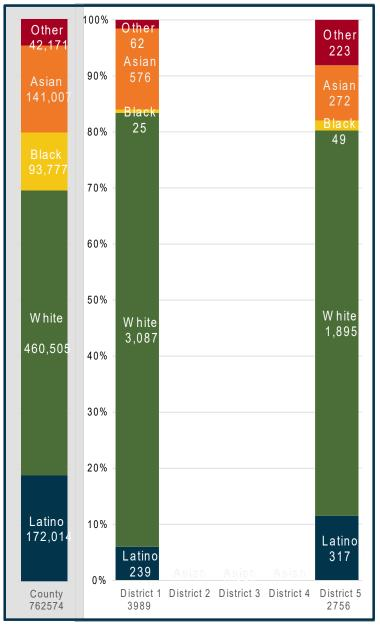


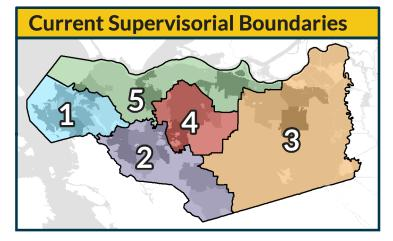
Prepared by the Department of Conservation and Development - GIS Group for the October 5, 2021 Board of Supervisors Public Hearing. Data Source: 2021 California State Redistricting Data, Adjusted P.L 94-171 Redistricting Data and block level Citizen Voting Age Population (CVAP), Districtr online mapping submission

Concept Total Variation	Population by District					
		District	Population	Variance	Percent	
		District 1	5,019	(228,594)	-97.85%	
2021 Population Population: 1,168,064 Equal Distribution: 233,613 Citizen Voting Age Population (CVAP): 762,574		District 2	0	(233,613)	-100.00%	
		District 3	0	(233,613)	-100.00%	
		District 4	0	(233,613)	-100.00%	
		District 5	4,222	(229,391)	-98.19%	

Written Description from Submission

Add Blackhawk & Diablo to District 2 and shift a piece of Walnut Creek to District 4





 $\leftarrow Next$

District 2

Basic Info

Submitter: DON TATZIN Location: Lafayette Submitted on: 9/17/2021 Type: written ID: w4783

Tags

Written Testimony

Having lived here for more than forty years, I think the current District 2 boundaries make the most sense of any I have seen. I would like to ensure that Lamorinda remains together.

Proceed to Submit a Comment

Comments & Feedback

No comments have been submitted.



We are the Party for and by the People

August 4, 2021

Honorable John M. Gioia Contra Costa County Board of Supervisors 1025 Escobar St. Martinez, CA 94553

Dear Supervisor Gioia,

You will shortly be reviewing the required redistricting of the Supervisorial Electoral Districts. The overwhelming principle we hope you will consider is to take into consideration the Communities of Interest to provide a proper reflection of the people. In this regard, the Democratic Party of Contra Costa County has discussed this matter and, by a unanimous vote, advises you that the fundamental basis of a Community of Interest starts with the maintenance of boundaries of the incorporated cities of the county, all of which have come together historically to present to the state a genuine community of interest by its very formation. We have attached the resolution for your information.

Therefore, we request, in consideration of the district lines to be established, that no incorporated city be divided such as is currently done with Pinole, Antioch and Walnut Creek.

As no city is larger than the average projected size of 230,000 residents and whereas you have the flexibility to arrange districts with up to net 10 per cent variation in total, the goal of not dividing any city is within reasonable achievement. We look forward to your accomplishment of this consideration in reflecting the above Communities of Interest.

Thank you,

Katu Kicklep

Katie Ricklefs Chair, Democratic Party of Contra Costa County



We are the Party for and by the People

Redistricting: Cities in Contra Costa County are to be undivided

Whereas the unity of cities is a major contributor to the development of political and social communities of interest in accordance with Democratic values;

Therefore, be it resolved that the Democratic Party of Contra Costa County requests and encourages the Board of Supervisors of Contra Costa County to direct staff and abide by a policy that, in the redistricting of Supervisorial Districts, no city shall be divided, unless there is a prior vote of the City's Council to accept a division; and

Be it further resolved that the Democratic Party of Contra Costa County will communicate this resolution to elected officials on the Board of Supervisors of Contra Costa County.

Submitted by Honorable Edi Birsan, District 4 Approved by DPCCC Membership, July 15, 2021 From: Roger Chelemedos (Email address deleted)
Date: Saturday, September 4, 2021 at 5:46 AM
To: Supervisor Candace Andersen <<u>SupervisorAndersen@bos.cccounty.us</u>>
Subject: Redistricting

Dear Supervisor Andersen,

I live in Lafayette on Reliez Valley Road and our area is in Federal Glover's district #5. As a part of the redistricting discussions, I think it is widely accepted that this area (extending your supervisorial territory through Grayson Rd) should be in your district. No offense to district 5, but this area has much more in common with your constituents than we do in more eastern Contra Costa County. Seems to be a holdover from 20+ years ago when this area was aligned more closely with Pleasant Hill.

While this county area may never annex into the City of Lafayette, we are in Lafayette school districts and participate in Lafayette Parks and Recreation

Thank you, Roger Chelemedos